

December 5, 2022

University of British Columbia Campus and Community Planning 2210 West Mall Vancouver, BC V6T 1Z4

Attention: Karen Russell, Manager Development Services

Wordsworth, 6138 Birney Avenue (Lot 6 Wesbrook Place) DP 22002 – Summary of design revisions

Karen,

Please find below a summary of proposed design revisions to Wordsworth, from the approved Development Permit submission dated May 2, 2022. The majority of revisions are related to normal design development and the coordination of mechanical and electrical systems, building code compliance review, and incorporation of REAP items. The requested revisions identified in our meeting with UBC CC+P staff of November 22, 2002 have been incorporated into this final submission.

Architectural Design Revisions:

- 1. Project Statistics: The total FSR Area has been reviewed and revised slightly as a result of further design development. We note, FSR area has increased 9 sq.ft. from 180,945 sq.ft. to 180,954 sq.ft., and remains below the maximum permitted. The suite mix has been revised to reflect the revision to Level 16 suite plans.
- 2. Parking Layout and Statistics: Underground parking level configurations have been revised based on further mechanical and electrical coordination, and building code compliance reviews with UBC, VFRS, and CCC.

Vehicle parking maximums were re-calculated to reflect the UBC Development Handbook parking requirements method of calculation, to provide disabled parking stalls in addition to the residential stalls (rather than from within the total residential stalls provided). The disabled stalls are distributed between visitor and residential stalls proportionally. Total proposed on-site vehicle parking has been revised from 264 spaces to 289 spaces.

Bicycle storage rooms in the parkade have been revised to reflect comments and discussion with Transportation and CC&P to include oversize bike spaces.

3. Elevations and Materials: The terracotta colour accents have been changed to a metallic gold tone metal panel. The finish has a metallic champagne appearance. We believe the gold colour will elevate the sophistication of the project and maintain the character of the building. Typical design development and envelope review has occurred through the energy modelling process.

970 Homer Street, Vancouver, BC V68 2W7, Canada T: 604.688.3252 I F: 604.688.5995 www.franclarchitecture.com PRINCIPALS Walter Francl R. Stefan Aepli Brendan Avery

ASSOCIATES

Christopher Comberbach, Jose Gonzalez, Jozef Kelbel, Vince Knudsen, Veronika Kurbet, Julien Léger, Judy Liu, Graham N. Merritt, Julia Mogensen, Megan Peters, Alain Prince, Ayme Sharma, Lala Vardanyan, Andrew Weyrauch



- 4. Lobby and Entry Canopy: Further design development work has been undertaken to accommodate building code tower exiting requirements adjacent to amenity and lobby, in coordination with interior design. Further design development is ongoing to the entry canopy.
- 5. Mechanical Penthouse: Through coordination and design development, the tower rooftop mechanical penthouse configuration has been revised to suit mechanical equipment layout requirements. Further exterior articulation has been provided as design has developed with input from envelope consultant and energy modelling results.
- 6. City Homes: A small amount of additional glazing has been incorporated into the end walls of the City Home clusters to take advantage of and provide daylighting to the end units.

Landscape Design Revisions

We include the following summary of revisions to the landscape design which has been provided by the Landscape Architect (Hapa Collaborative) in collaboration with the applicant.

- 1. The configuration of the central courtyard has been revised. Two garden pathways have been combined into one continuous concrete paver pathway for convenience and emergency access.
- 2. Shared courtyard tables and benches were added to both ends of the pathway.
- 3. The sidewalk along Ross Drive has been revised to its original condition.
- 4. Landscape design has been developed to accommodate grading, structure, and mechanical systems, including the removal of one connection through the side parallel to Ross,
- 5. Lobby entrance layout has been updated to reflect the revised architectural design and design development.
- 6. All bike racks have been changed to the standard UBC bike rack (the inverted U type). Bike rack layouts have been further developed to accommodate site conditions and coordination.
- 7. An additional existing tree has been proposed for removal since it is too close to the parkade edge for realistic retention. Refer to arborist report.
- 8. All tree up-lighting were removed from the lighting plan see L1.51.
- 9. The east-west pathway has been widened to 7' on Birney side, and 6' on the greenway side. The gathering space has been opened up a bit more.

Should you require any additional information, drawings or diagrams, or clarification on the enclosed, please don't hesitate to contact us.

Sincerely,

Graham Merritt Architect AIBC Franct Architecture Inc.

www.franclarchitecture.com office@franclarchitecture.com

WORDSWORTH

Development Permit Permit Submission May 3, 2022


Revised Submission - DP Minor Amendment December 5, 2022







HAPA COLLABORATIVE



May 2022 / DPMA Rev. December 5, 2022 Polygon Homes | Francl Architecture Inc. | Hapa Collaborative

PROJECT STATISTICS

Variance Request
Request height variance of up to 4'-6" due to
slope across the site and height calculation
based on sloped base plane method of
calculation. Refer to sections on page 33. We
note, the ground level of the 16 storey tower
is set for accessible entry at the lobby, and is
recessed below grade approximately 2'-0" at the
nowho and of the toward

• Tower Level 16 suite mix

Development Handbook parking requirement

ot 6, District I			-		LIIZS	-0-		
Birney Avenue		ss Driv	ve					
South Campus	5							
Jniversity of E	British Co	olumbi	а					
ite Area		51,708	sf					
		Allowed		Proposed		FSR remaining		
SR uilding Area		3.5 180,978	sf	3.50 180954 :	sf	24 sf		
ite Coverage		50	%	47	%			
etbacks								
elocka			Required		Proposed			
ront, Rear and Side			2.5 m		2.5 m			
uilding Height								
			Allowed		Proposed			
uilding Height		48m	157.4803 ft	49.372m*	161.9803 ft*	*Height Variance R	lequested	
lo. of Storeys Tower lo. of Storeys City Homes			16 3		16 3			
otal No. of Parking Levels					2 - 1/2			
otal No. of Amenity Levels otal No. of Mechanical Floor	Rooftop Mech / E	lev. Over-run	& Elev. Machir	ie Rm)	1			
				- ,				
uilding Areas								
ower		Gross	Amenity	Exclusi Storage Total	ons M&E Total			FSR A
	Level 1	10,216	2,331	390	197			7
	Level 2 Level 3	10,241 10,495	1,786	427 543	209 275			7 9
	Level 4	10,495		543	275			9
	Level 5	10,495		543	275			9
	Level 6 Level 7	10,495 10,495		543 543	275 275			9
	Level 8	10,495		543	275			9
	Level 9	10,495		543	275			9
	Level 10	10,495		543	275			9
	Level 11	10,495		543	275			9
	Level 12 Level 13	10,495 10,495		543 543	275 275			9 9
	Level 14	10,495		543	275			9
	Level 15	10,495		543	275			9
	Level 16	8,090		233	168			7
	Total	164,982	4,117	8,109	4,148			148
ity Homes	Level 1	12,342						12,
	Level 2	12,320			308			12,
	Level 3 Total	8,756 33,534		880				8,
roject Total		198,516				0		180
uite Count								
Sour	Studio	1 bed	1 bed +den	2 bed	2 bed PH	2 bed + den PH 3 bed PH	3 bed CH	Tota
Patrica -	392-488 SF	525-569 SF	576-587 SF	886-972 SF	1077-1248 SF	1086 SF 1237-1239 SF	1519 SF	
lighrise	16	86	43	58	3	1 2	-	209
ity Homes							22	22
								231
arking Stall Count	Maximum		Proposed					
tesident Regular Stalls	241		216			elopment Handbook Section 7.5)		
tesident Small Car Stalls	25% of total		25			ax. 1 stall per 70m2 building area		
tesident Accessible Stalls isitor Regular Stalls	21 24		21 24		ownhouses (n	nax. 2 stalls per unit)	44	
riogona otallo	25% of total		0					
isitor Small Car Stalls								
isitor Small Car Stalls isitor Accessible Stalls total	3 289		3 289	-		lesident Parking	241	

347 116

446 116

(per UBC Devel't Handbook: min. 1.5 bicycle spaces per dwelling unit)

(minimum 0.5 bicycle spaces per dwelling unit)

CONTENTS

COVER PAGE **TABLE OF CONTENTS & PROJECT STATISTICS** CONTEXT SITE & CONTEXT PHOTOS SURVEY PLAN (APLIN & MARTIN) SITE ANALYSIS SHADOW ANALYSIS SITE PLAN DESIGN RATIONALE PERSPECTIVE RENDERINGS

FLOOR PLANS

TOWER GROUND LEVEL PLAN TOWER LEVEL 2 PLAN TOWER LEVEL 3-15 PLAN TOWER LEVEL 16 PLAN TOWER ROOF PLAN CITYHOMES GROUND LEVEL CITYHOMES LEVEL 2 CITYHOMES LEVEL 3 PARKING LEVEL 1 PARKING LEVEL 2 PARKING LEVEL 3

ELEVATIONS

WEST ELEVATION (BIRNEY) EAST ELEVATION (GREENWAY) TOWER NORTH ELEVATION TOWER SOUTH ELEVATION CITYHOME ELEVATIONS

SITE SECTIONS

TOWER LONGITUDINAL SECTION TOWER CROSS SECTIONS **CROSS SECTIONS TOWER & CITYHOMES**

TOTAL ARCHITECTURAL SUBMISSION

Class II - Visitors

Varia Requ

is set reces north end of the tower.

DP Minor Amendment Dec.5, 2022

Project Statistics revisions:

FSR area calculations

• U/G vehicle parking stall count revised per UBC

method of calculation

I III 1 2 3 4 5 7 8-10 11-14
15 16 17 18 19 20 21 22 23 24 25
26 27 28 29 30
31 32 33 (34 PAGES)





May 2022 / DPMA Rev. December 5, 2022 Polygon Homes | Francl Architecture Inc. | Hapa Collaborative

CONTEXT

SITE

Lot 6 of Wesbroook Place is a 4,804m2 (51,708 sq.ft.) site located at the corner of Ross Drive (to the south) and Berton Avenue to the west. The north and eastern boundaries are defined by pedestrian greenways. Scholar's greenway to the east connects the nearby entrance of UBC Farm to Mundell Park and beyond. Webber Lane to the north is part of the east-west pedestrian throughway (green street) connecting Mundell Park to Berton Avenue and to Wesbrook Village center. This throughway incorporates a cascading stream landscape feature which directly borders Lot 6. The stream is the source to the pond at Mundell Park.

The existing site grades are gentle, sloping evenly from its highest point at the north corner to the south corner with a total drop of 3.57m (approximately 11'-8"). There is a slightly steeper cut down along the eastern boundary to navigate the grade transition down to Scholar's greenway and Mundell park.

CONTEXT

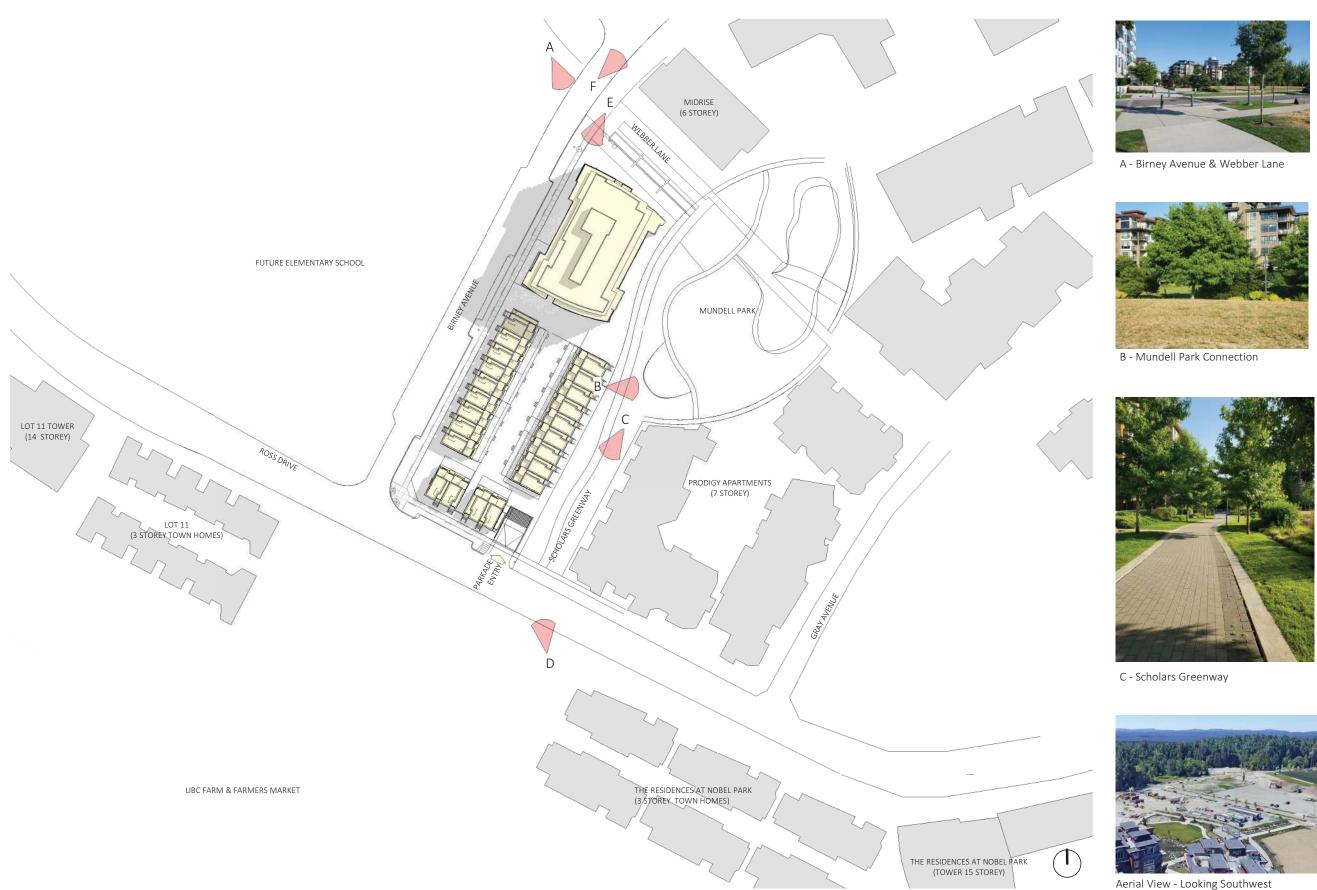
Mundell Park is located directly east of Lot 6. This neighbourhood park is a node at the intersection of the two greenways and is a significant public outdoor amenity space. Its focal point is a natural pond, with an island and a pedestrian bridge crossing which completes the northsouth pedestrian throughway connection. The park also incorporates grassy areas and playground structure at the southern end.

The park is surrounded by existing 6 and 7 storey residential developments along the northern, southern and eastern boundaries. Lot 6 is the last remaining site in the block to be developed.

Across Ross Drive to the south is a section of natural forest, UBC Farm, and the Salish Sea, which will be visible from higher levels of the tower. The site to the west across Berton Avenue is currently undeveloped but will become an elementary school and playing field in future.

Left: Illustrative Massing of the Wesbrook Place Neighbourhood Plan with project site | From http://planning.ubc.ca/sites/planning.ubc.ca/files/images/DRAFT%20 Wesbrook%20Place%20NP%20Illustrated%20Amendment%20Feb%204%202016.jpg

DP Minor Amendment Dec.5, 2022 - No changes this page



SITE & CONTEXT PHOTOS



D - From UBC Farm Entrance



E - Birney Avenue - Looking South




F - Birney Avenue at Webber Lane



Aerial View - Looking Northeast

DP Minor Amendment Dec.5, 2022 - No revisions this page Wordsworth | Revised DP Minor Amendment Submission



TOPOGRAPHIC SURVEY PLAN OF LOT 6 DISTRICT LOT 6494 GROUP 1 NEW WESTMINSTER DISTRICT PLAN EPP29484

> 1 PLAN EPP29484

 0
 Loss allow

 0
 Loss allow

 0
 Colors allow

 0
 Solaris allow

 0
 Solaris allow

 0
 Solaris allow

 0
 Solaris allow service

 0
 Loss allow service

 0
 Loss allow service

 0
 Loss allow service

SYMBOL LEGEND

NOTE: ALL ELEVISION OF DETINGES SHOPS WE IN KETTEL INFO ALL BOOKS INDUCTION OF DETINGES ALL DEVISION OF DETINGENTIAL ALL DEVISION OF DETINGENTIAL ALL DEVISION OF DEVISION OF DEVISION OF DEVISION ALL DEVISION OF DEVISION OF DEVISION OF DEVISION OF DEVISION ALL DEVISION OF DEVISIONO OF

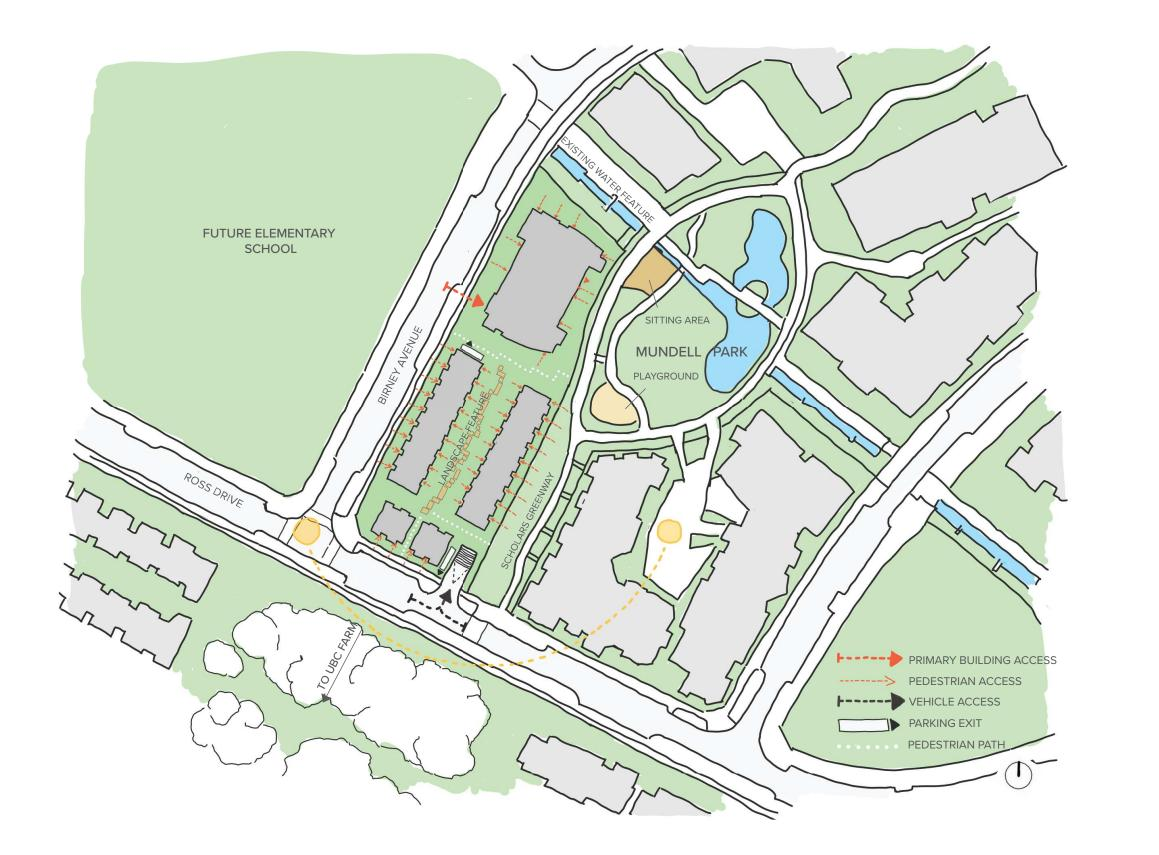
Contour internal - 0.25 methes the flat score fre location of visible fightings only and does not addred by some schweds that may doet on on addred the subject still. Methods international visibilities were still stated and addred the contributed of addred by Methods international visibilities

 $\widehat{\mathbb{C}}$ som convenier restruction. The prove is a match and but not be a little or restruction with the transmission of the second s

APLIN & MARTIN SECHATICS LAND SURVEYING LTD. 201, IDADI SLIDI AVENUE SURVEY, SC VINDER 600-587-9889

SITE SURVEY





SITE ANALYSIS

PROGRAM

The proposed Lot 6 development consists of a 16-storey residential tower component located at the northern portion of the site. Twentytwo 3-storey city homes are located in the southern portion of the site, fronting Birney Avenue, Ross Drive, and Scholar's Greenway. Passageways allow for access through to the semi-private courtyard space. The below grade parking access is discretely located at the southeastern corner of the site, which is a natural low point that minimizes the extent of exposed ramp entry, with the remainder screened by an overhead trellis structure.


The tower contains 209 suites, predominantly 1-2 bedroom units with some studios and six penthouse suites from 2 to 3 bedrooms. The entry lobby is located near the southwest corner of the tower and adjacent amenity room space fronts onto the common courtyard with the city homes. The development guidelines specific to this site allow for a 16 storey tower (not to exceed 48m). However, given the existing topography which slopes both the length and across the site, the proposed 16 storey tower exceeds the 48m height limit. A request for height variance of 4'-6" is included with this submission. The height calculation method (base plane) employed was based on the City of Vancouver zoning method (which effectively generates a diagonal maximum height envelope).

The city homes are connected in clusters of two and nine homes, and maintain a 3-storey volume where they face onto Birney Avenue, Ross Drive and the greenway to provide continuous street edge, and to better relate to scale and massing of adjacent developments. Street level entries and private patios at most homes step up or down as grade falls away over the length of the site and in cross section across the courtyard, to create a sense of individuality for each home. On the courtyard side, the city homes are terraced at the upper level. The semi-private courtyard provides a focal point the forest at the south and connection to the tower to the north.

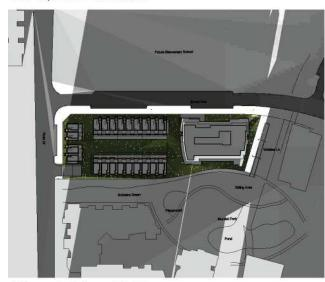
Underground parking will be provided for both residents and visitors. The penthouse units will each have designated secure private garages. Secure bicycle storage, storage lockers, garbage & recycling facilities and service rooms will also be provided below grade.

This development is designed to REAP Gold standards and is targeting Step 3 of the BCBC Energy Code. Step 3 compliance to be verified with the preliminary energy analysis.

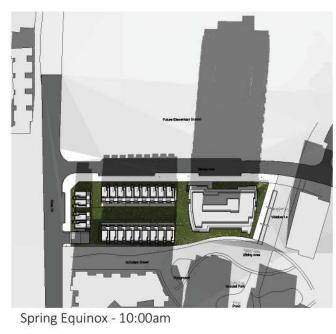
DP Minor Amendment Dec.5, 2022 - Program wording updates this page



Fall Equinox - 08:30am

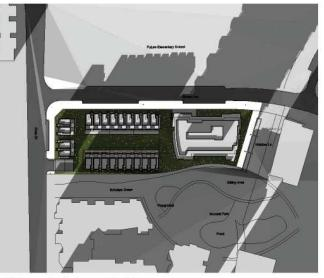


Winter Solstice - 08:30am

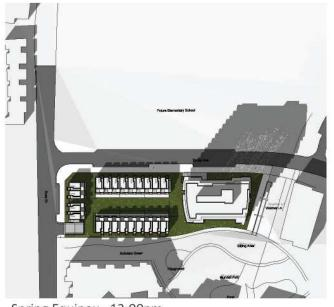




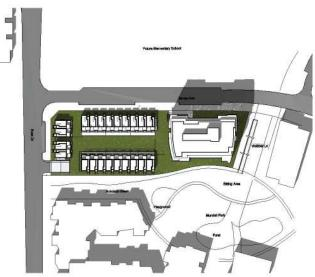
Summer Solstice - 10:00am



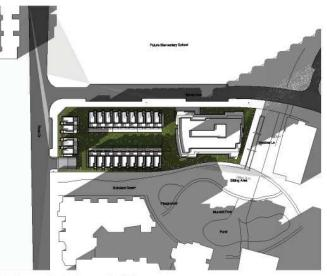
Winter Solstice - 10:00am



Spring Equinox - 12:00pm

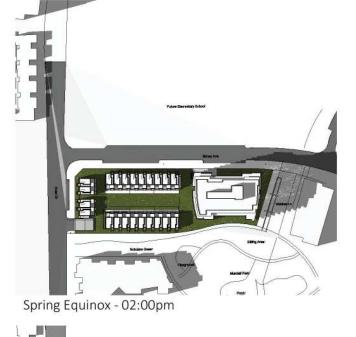


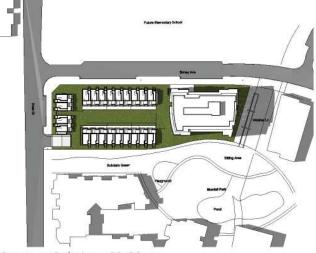
Summer Solstice - 12:00pm



Winter Solstice - 12:00pm

SHADOW ANALYSIS PRESCRIBED STUDIES

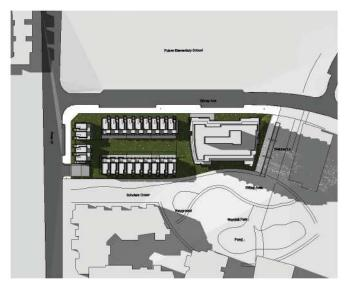




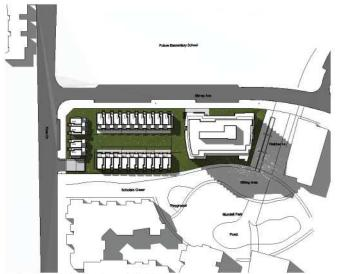
Summer Solstice - 02:00pm



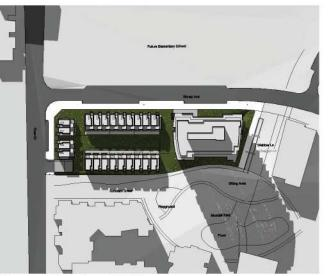
Winter Solstice - 02:00pm DP Minor Amendment Dec.5, 2022 - No revisions this page Wordsworth | Revised DP Minor Amendment Submission



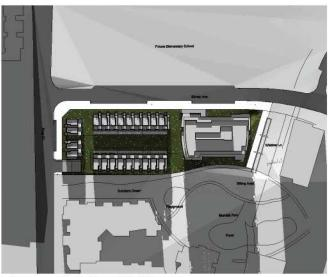
Spring Equinox - 04:00pm



Summer Solstice - 04:00pm



Summer Solstice - 06:00pm



Summer Solstice - 08:00pm



Winter Solstice - 04:00pm

3

SHADOW ANALYSIS ADDITIONAL STUDIES

The effects of shadowing by the proposed development (and adjacent existing developments) on Mundell Park and the future elementary school site have been studied at the prescribed dates and times.

Additional times have also been studied, where use of these public spaces would be commonplace such as in late afternoon, early evening in summertime, and pre-school hours at the future school site.

DP Minor Amendment Dec.5, 2022 - No revisions this page

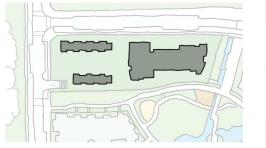


SITE PLAN

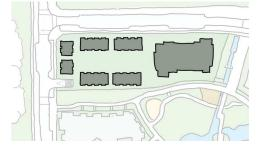
tower lobby & tower stair exiting revised

Wordsworth | Revised DP Minor Amendment Submission

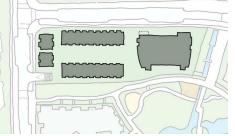





Iteration 1 - Pre-application AUDP • 7 City Homes • 239 Tower Units




Iteration 2 - AUDP Submission • 20 City Homes • 220 Tower Units



Iteration 3 - Current Revised DP Submission • 22 City Homes • 209 Tower Units





Lot 6



Images: Illustrated Land Use Plan and 3D Illustrative Plan from Wesbrook Neighbourhood Plan (P-11 & P-12)

DESIGN RATIONALE

Background

.

.

•

•

The UBC Wesbrook Place Neighbourhood plan (illustrative plans P-10 & P-11) indicates a massing distribution across Lot 6, with a 16-storey tower located at the northern portion of the site, roughly square in proportion, and the remainder of the site as three storey townhomes. The site coverage shown is distributed approximately as a split of 1/3 tower and 2/3 townhomes, with a permitted density up to FSR of 3.5.

Overshadowing of Mundell Park and the future school site by the tower component was a primary consideration in determining the tower placement prescribed in the neighbourhood plan.

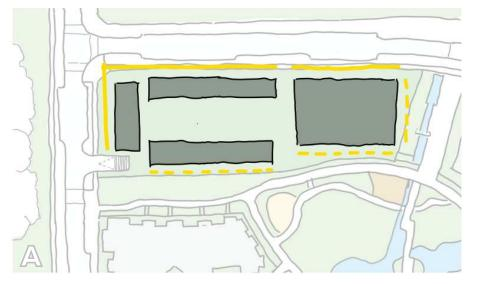
Process & Evolution of the Proposed Design - Through commentary received at the Pre-AUDP, AUDP, DRC and discussions with UBC CC&P, the design team was encouraged to re-examine the design in accordance to a number of overall guiding principles for this site and consider revisions to better align with the Neighbourhood Plan, including the following:

- Maintain (as closely as possible) the intent of site massing and density as shown in illustrative plans P-10 & P-11 of the neighbourhood plan:
 - Increase proportion (density and site coverage) of City Homes to reduce Tower footprint
 - Maintain prescribed site division line (~1/3 to 2/3 proportion) between Tower and City Homes
 - Study tower base (podium) and relationships to grade
 - Study effects of tower placement and tower form on overshadowing adjacent public spaces and ways to mitigate



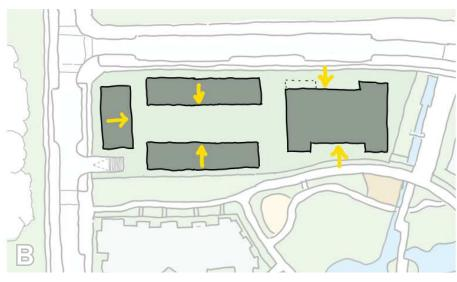
DP Minor Amendment Dec.5, 2022 - No revisions this page

Wordsworth | Revised DP Minor Amendment Submission

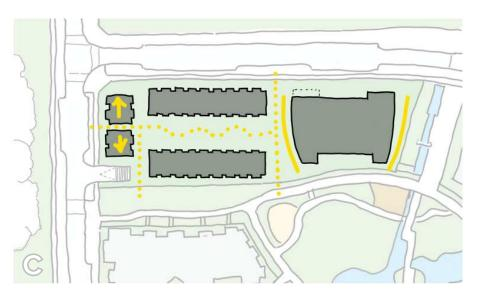


Neighbourhood Plan massing

• Define street edge conditions



- Increase density at city homes to reduce tower floor plate
- Adjust tower massing to reduce overall length



• Porosity (access) through site

Crescent shaped tower faces, natural context



• Refine tower corners to reduce shadowing and perceived tower length

Sense of arrival - define entries

DESIGN RATIONALE

Proposed Development

The proposed form of development has evolved in consideration of this guidance, to more closely respect the policies of the Wesbrook Place Neighbourhood Plan. Overall siting revisions can be summarized as follows:

The revised overall site division between City Homes and Tower now closely approximates the prescribed 1/3 to 2/3 division and maintains FSR 3.5.

The density of the City Homes is increased to twenty-two homes facing Birney Avenue, Ross Drive, and Scholars Greenway. These are re-shaped into a deeper row house proportion, and have increased in area to reduce the tower floor plate. The City Homes are grouped into clusters to maintain visual and pathway connections to the semi-private interior courtyard.

The tower massing is redefined to fall within the overall prescribed site division and to reduce over-shadowing of Mundell Park and the future school site. The tower plate is reduced in length significantly and is pulled further north toward the building setback. The tower is re-shaped and internally re-planned (incorporating separate internal cores) in order to extend units outward, closer to the west and east building setback lines.

The tower extends to 16 storeys as permitted, however a height variance of up to 4'-6" is requested. The 48m height limit across this sloped site would not otherwise allow for an accessible ground level at 16 storeys in building height.

Articulation of the tower base (podium) and grade relationships have been refined, and are described in the building massing design rationale. Courtyard and semi-public passageways and access through the site is discussed in more detail with the design rationale provided by the Landscape Architect.

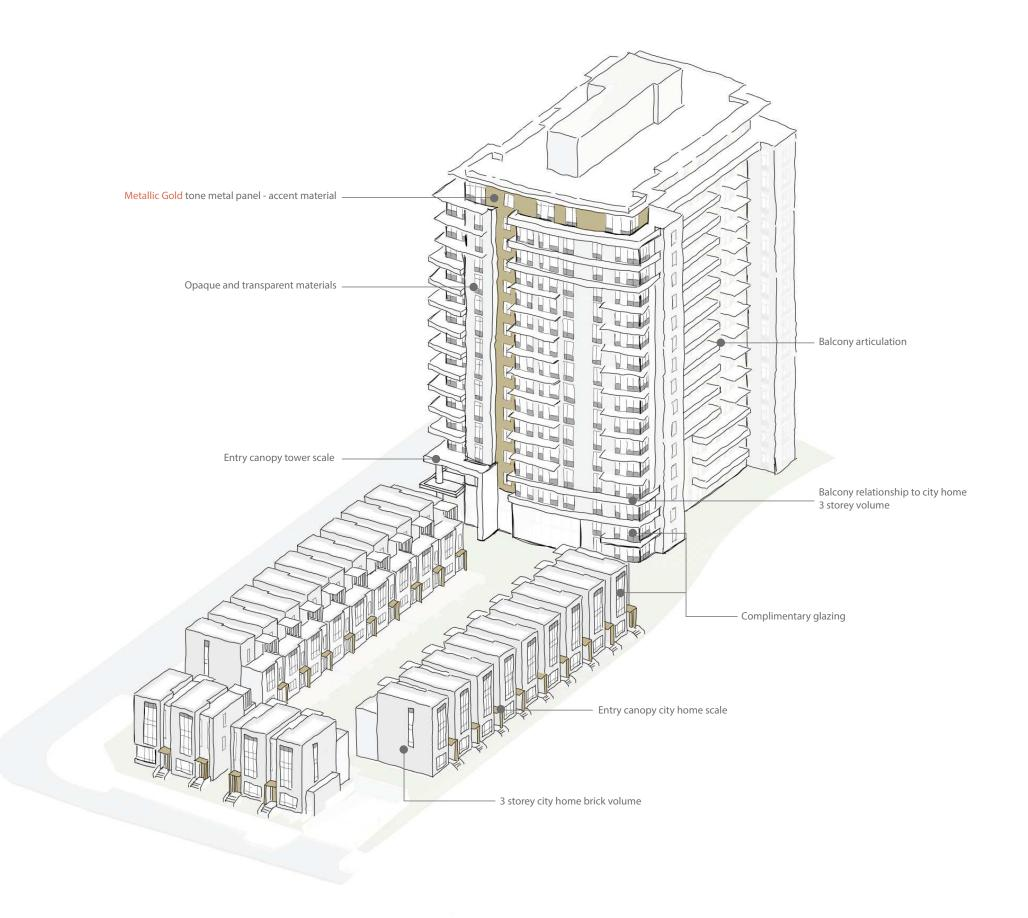
Building Form and Material

Tower - A series of form manipulations are introduced to break down the overall mass of the tower into more discernible elements and provide a finer level of detail at a human scale.

Beyond siting of the tower, shadow analysis identified the southeast tower corner as having the greatest impact on shadows cast on Mundell Park. Shaping the tower form with a gentle crescent shaped facade mitigates the shadow cast, shortens the overall perceived length of the east facade, and introduces a relationship to the natural context and curves of Mundell Park. Further the building corners are stepped back to further reduce shadowing.

Given the tower proportions (height-to-floor plate), efforts are made to emphasize a more slender appearance by using facade elements, colours, and tones organized vertically. At the north and south facades, grey metal spandrel panel runs vertically with a vertical band of terra cotta coloured panel extending up to and connecting the penthouse level. At the west and east elevations, the main fields of wall are also rendered with a metallic gold coloured panel system. These areas are nearly square in proportion and form a background, behind which white painted balconies project, and are modulated in a rhythm.

DP Minor Amendment Dec.5, 2022 - Building Form and Material wording updates this page



DESIGN RATIONALE

Building Form and Material

Tower (continued from previous page) -

The tower entry and sense of arrival is signalled by a three-storey white (metal panel clad) folded plate form, which carves back to a double-height lobby, with an independent canopy and feature columns, maintaining an open ground plane at the corner. A 3-storey tower podium datum carries across through use of white horizontal bands to relate back to the adjacent City Homes and ground the tower.


The material palette is common to both the Tower and City Homes, to read as a single cohesive development while providing opportunities for accents at different levels of detail and at human scale. As the scheme has developed, colours and materials have been muted to simplify the expression of the tower.

City Homes - The City Homes are defined in row house form with a threestorey frontage, stepped parapet line, and set back entries with a raised stoop. The homes are grouped into clusters, each stepping down as the grade falls away. Passageways provide glimpses into the courtyard. The homes are terraced with outdoor decks overlooking the courtyard.

Architecturally, the language is clean and minimal. A simple three-storey brick volume is defined with punched openings and repeated. In between, a neutral slot is formed, denoting vertical circulation within the home, clad with metal spandrel panel and glazing. Accent coloured entry doors, metal entry canopies, vertical fins and window shrouds provide human scaled detail, and reinforce a sense of individuality. On the courtyard side, metal panel cladding provides a common base and ties the groupings together as a single building.

The colour palette is tonal, dark charcoal grey brick, warm medium gray metal panel and spandrel panel, with accent coloured elements (entry doors, canopies) in the metallic gold colour to match the tower.

Bird Friendly strategy - Glass guards are provided at balconies across both the tower and City Home decks. Following strategies outlined in the UBC Bird Friendly Design Guidelines for Buildings, patterned fritted glass will be incorporated into the glass guards (all locations).





DP Minor Amendment Dec.5, 2022 - Building Form and Material wording updates this page

Wordsworth | Revised DP Minor Amendment Submission



PERSPECTIVE RENDERING VIEW FROM BIRNEY AVE & WEBBER LANE





PERSPECTIVE RENDERING VIEW FROM ROSS DRIVE & BIRNEY AVE

DP Minor Amendment Dec.5, 2022 - Design Development rendering added




DP Minor Amendment Dec.5, 2022 - Renderings updated



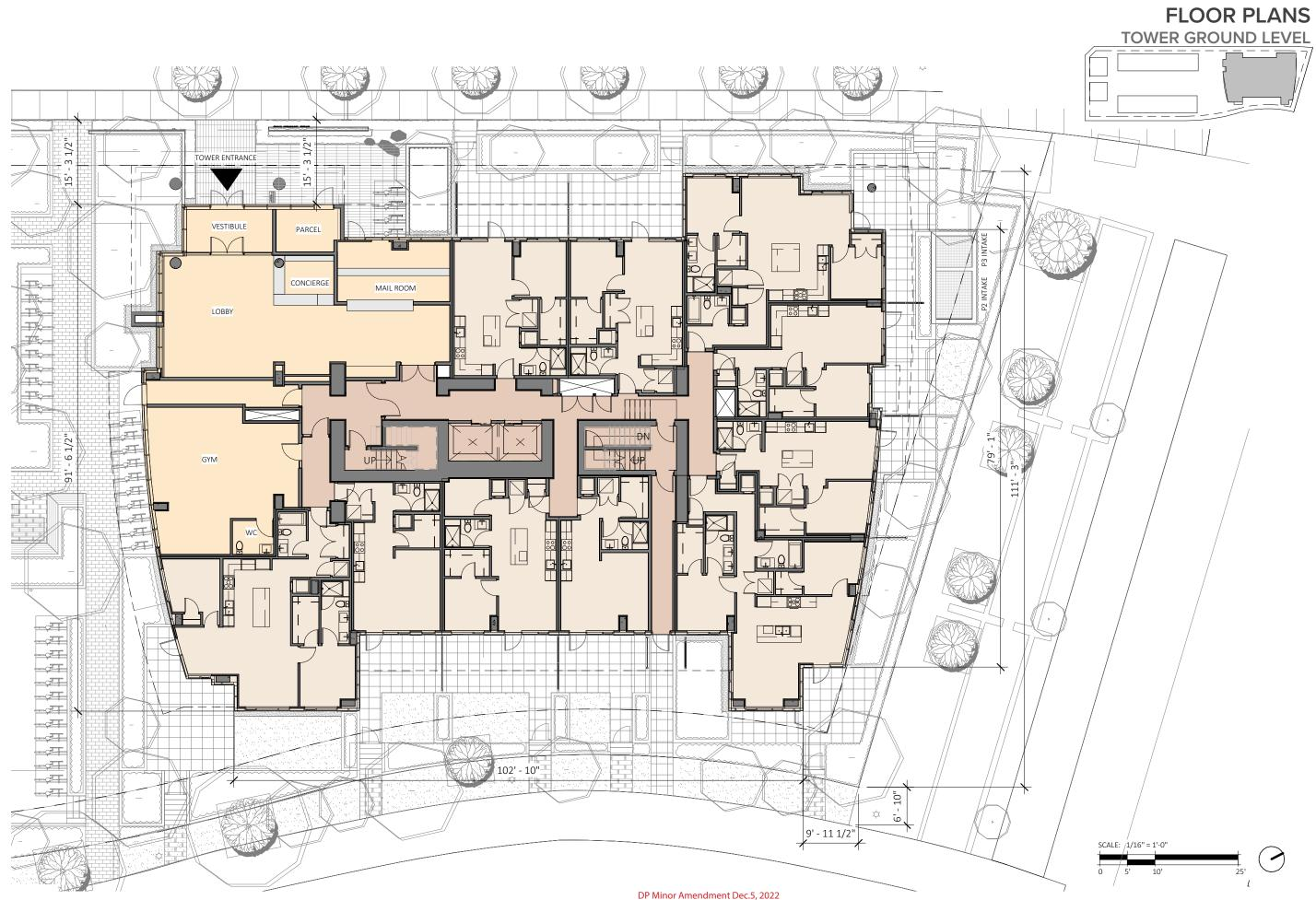


PERSPECTIVE RENDERING VIEW FROM BIRNEY AVENUE & ROSS DRIVE

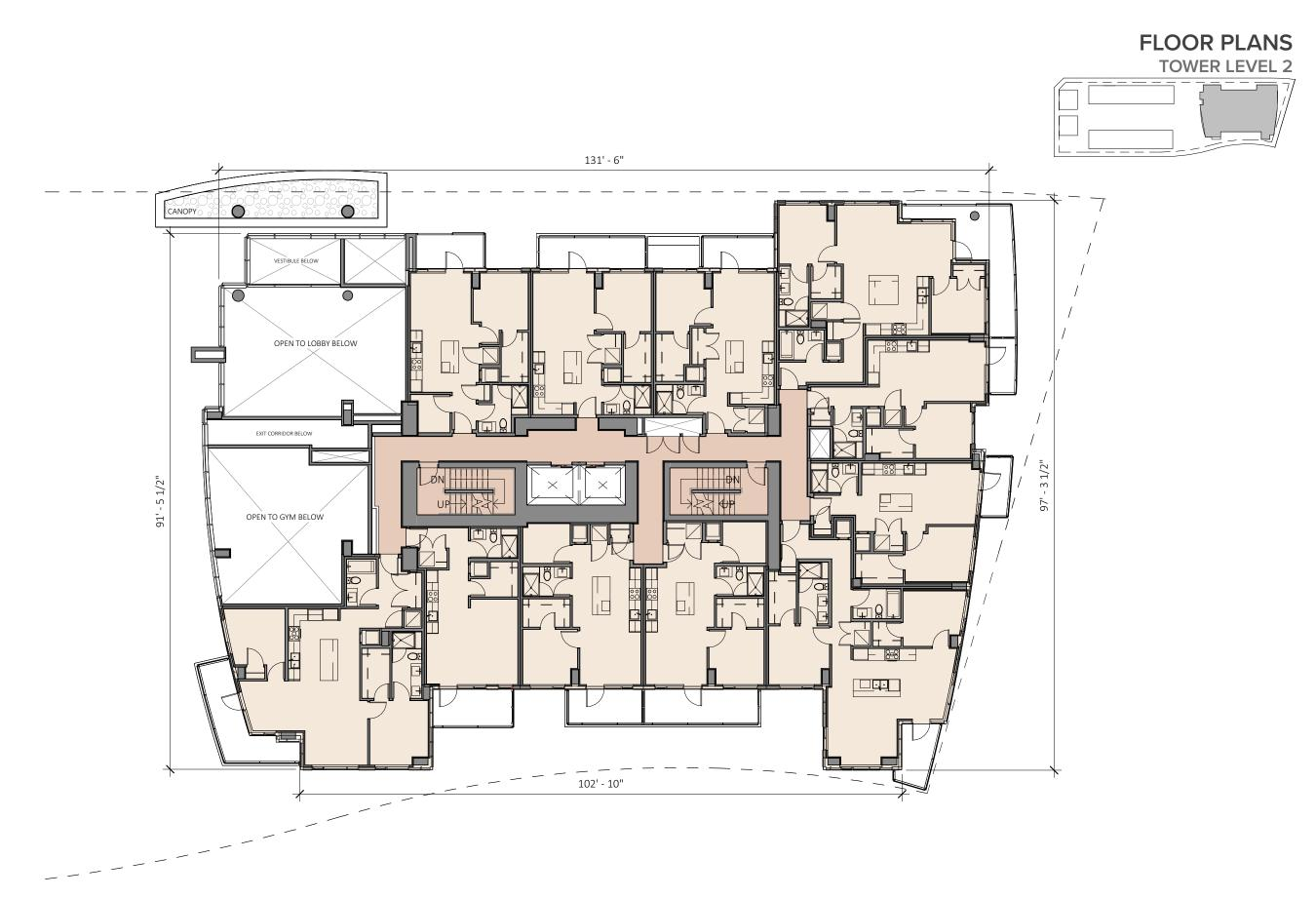


PERSPECTIVE RENDERING VIEW FROM MUNDELL PARK

DP Minor Amendment Dec.5, 2022 - Rendering updated



floor plan revisions (lobby & tower stair exiting)
FSR area calculations updated in project statistics

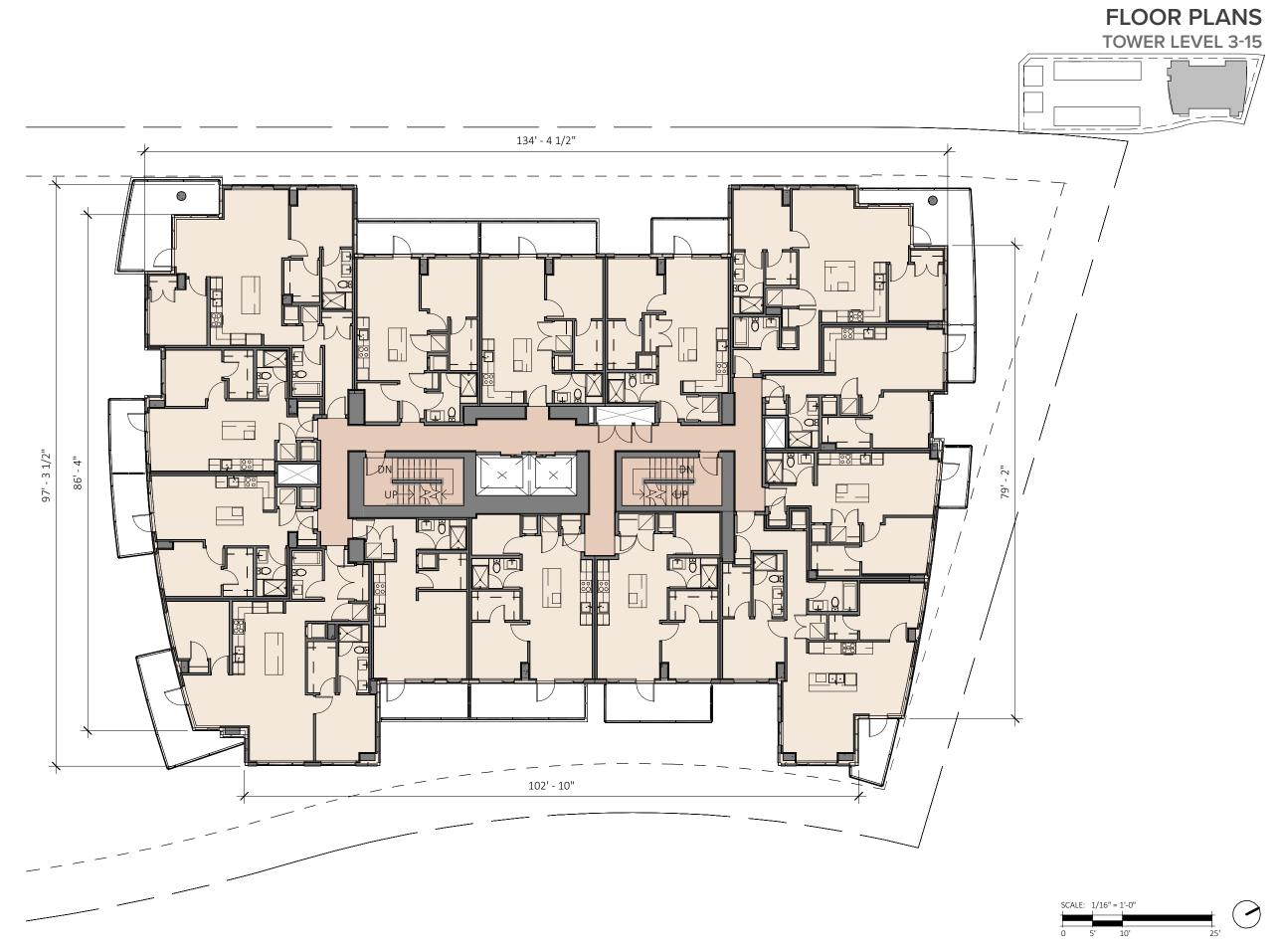






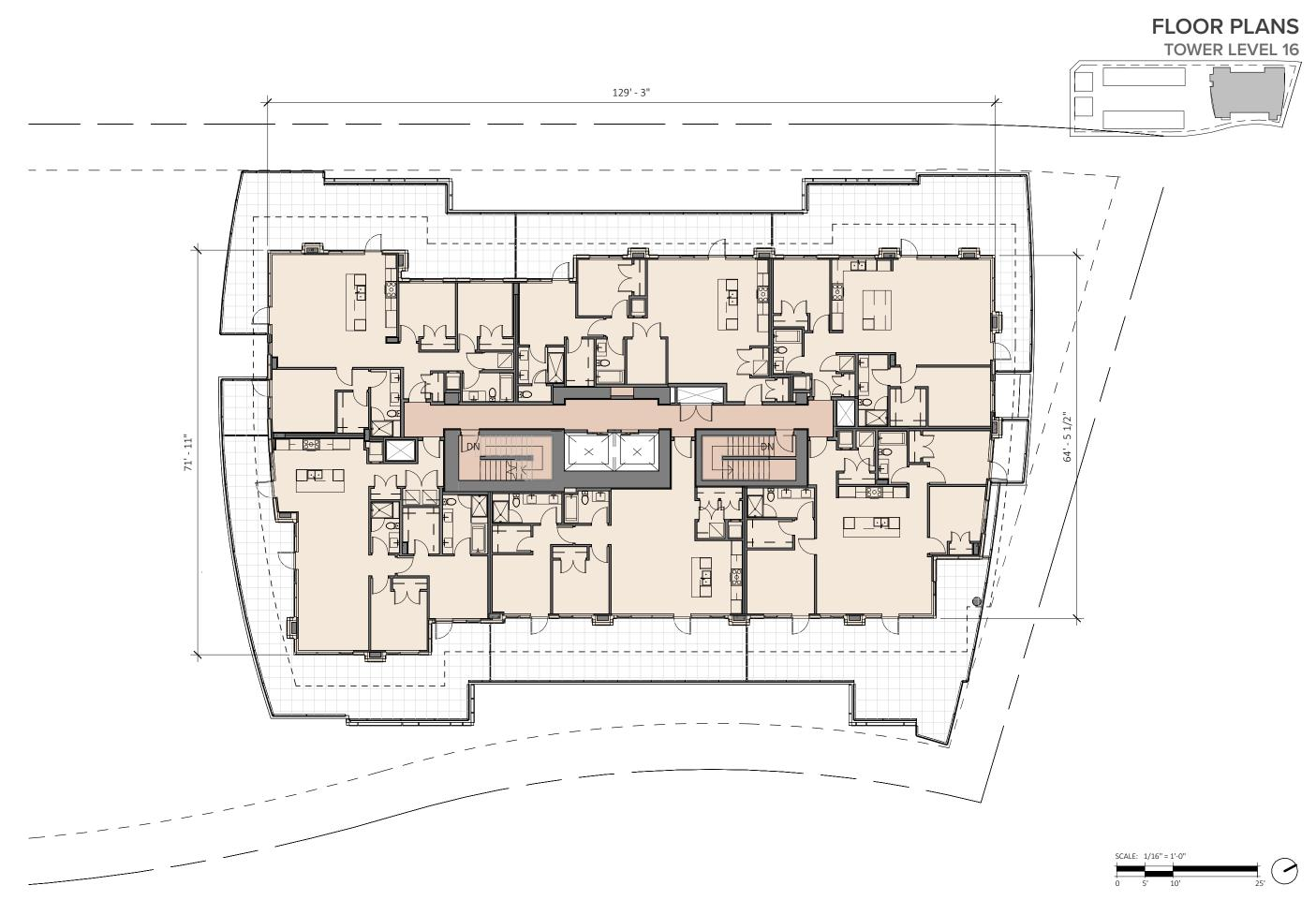
DP Minor Amendment Dec.5, 2022 • floor plan revisions (lobby & tower stair exiting) • FSR area calculations updated in project statistics

Wordsworth | Revised DP Minor Amendment Submission

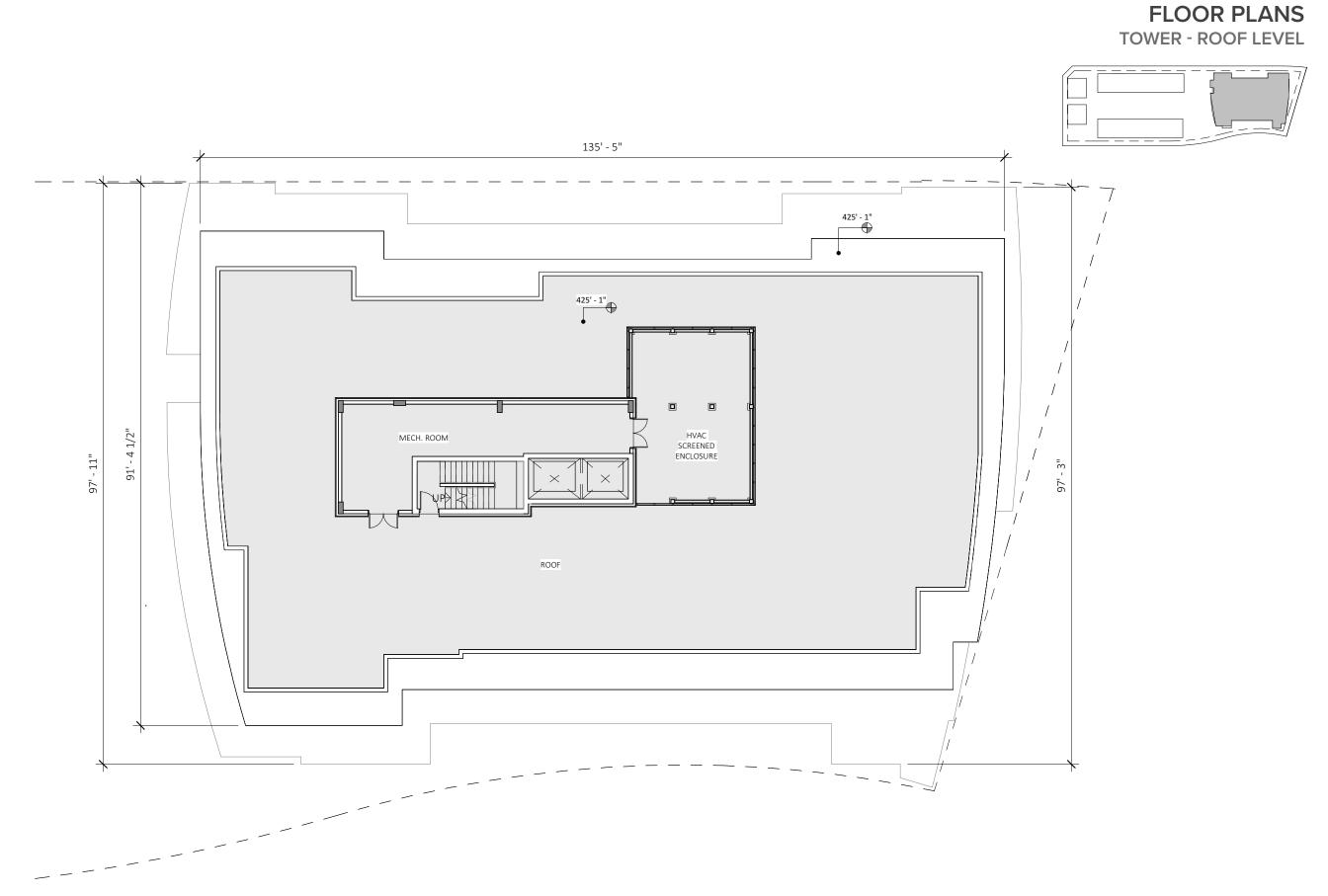




DP Minor Amendment Dec.5, 2022 • FSR area calculations updated in project statistics



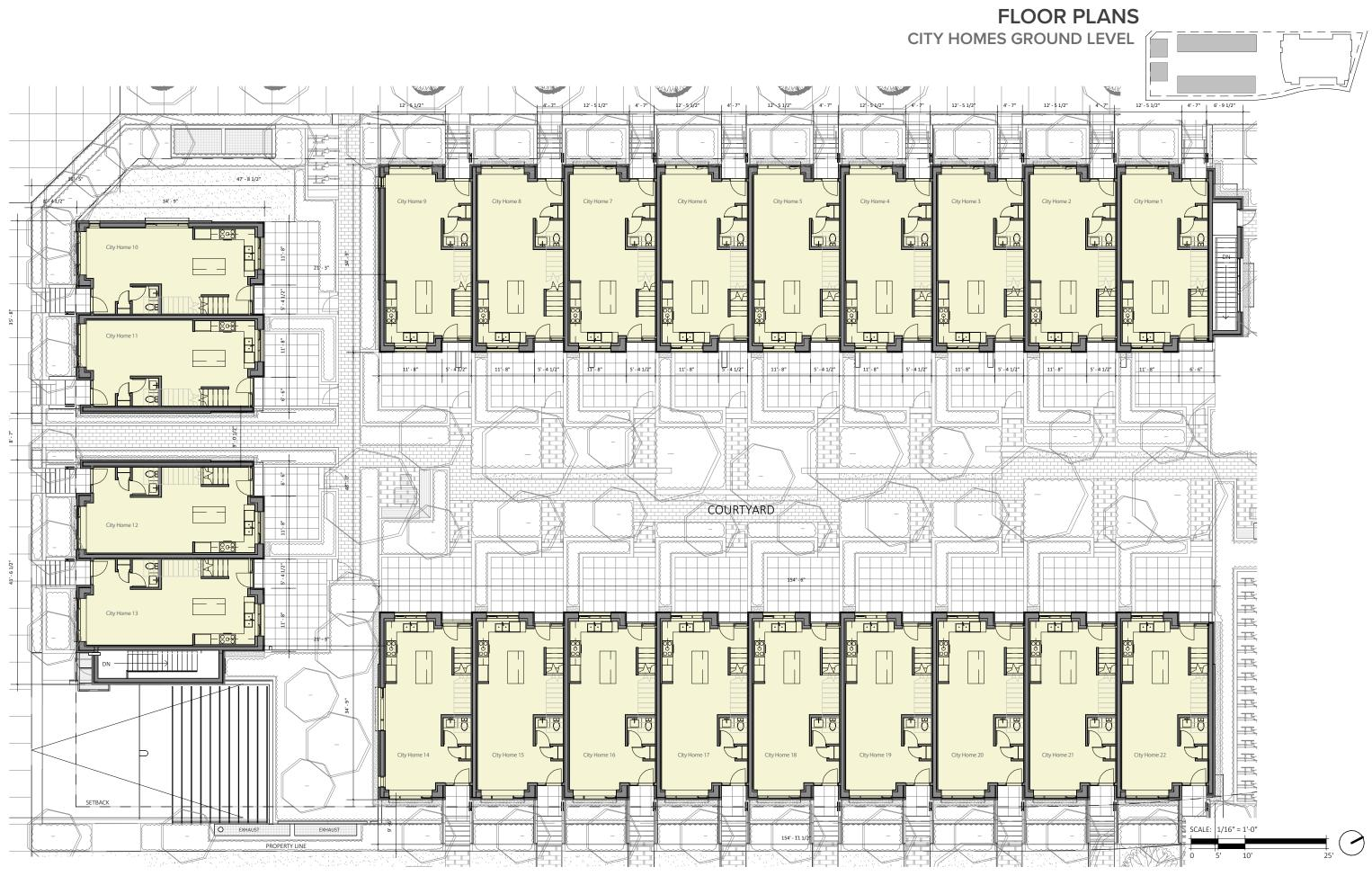
DP Minor Amendment Dec.5, 2022 • Penthouse suite layout / suite mix revisions • FSR area calculations updated in project statistics



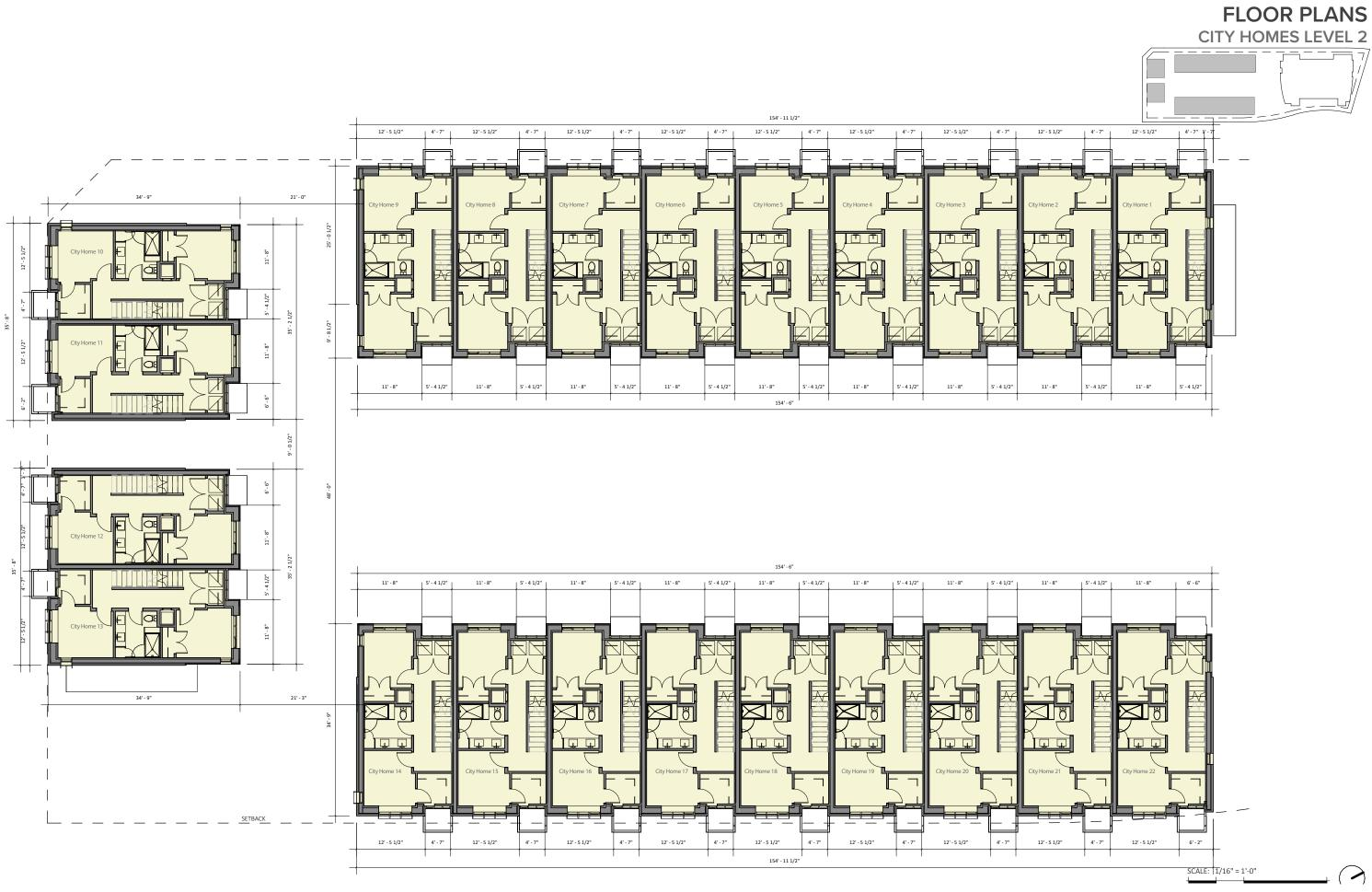


DP Minor Amendment Dec.5, 2022 • rooftop mechanical penthouse & equipment configuration revisions

Wordsworth | Revised DP Minor Amendment Submission



DP Minor Amendment Dec.5, 2022 • FSR area calculations updated in project statistics Iandscape updated / parkade ventilation added

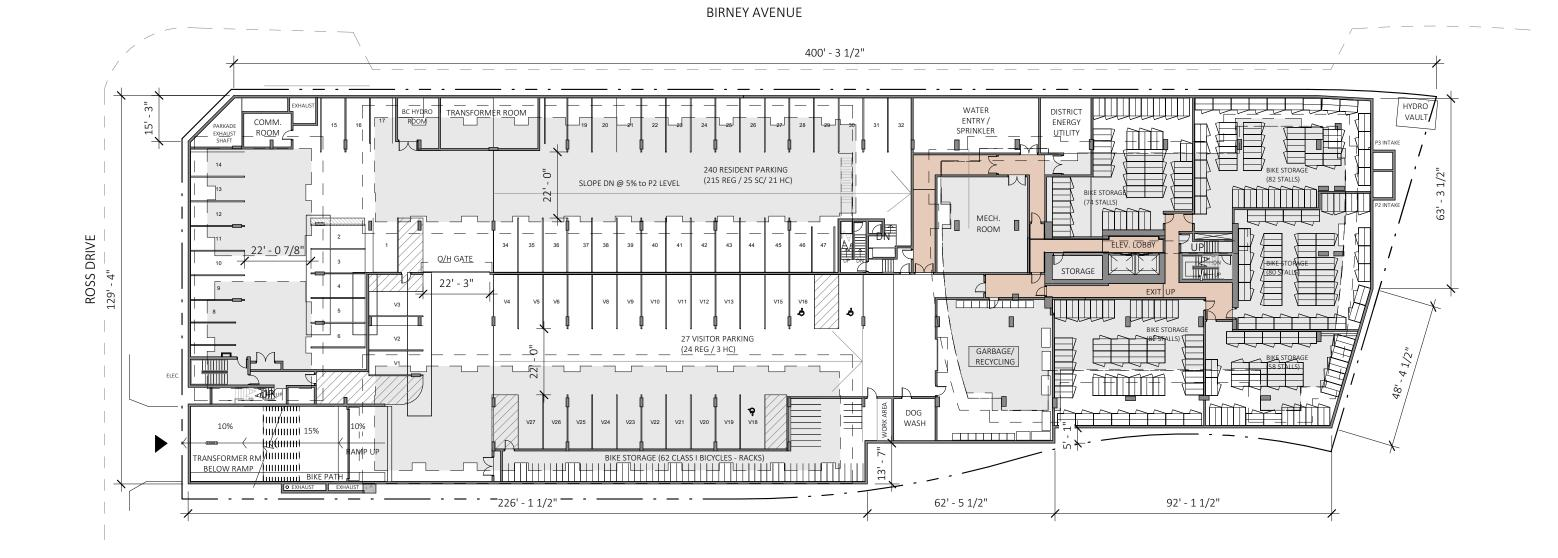


DP Minor Amendment Dec.5, 2022 • FSR area calculations updated in project statistics



• FSR area calculations updated in project statistics





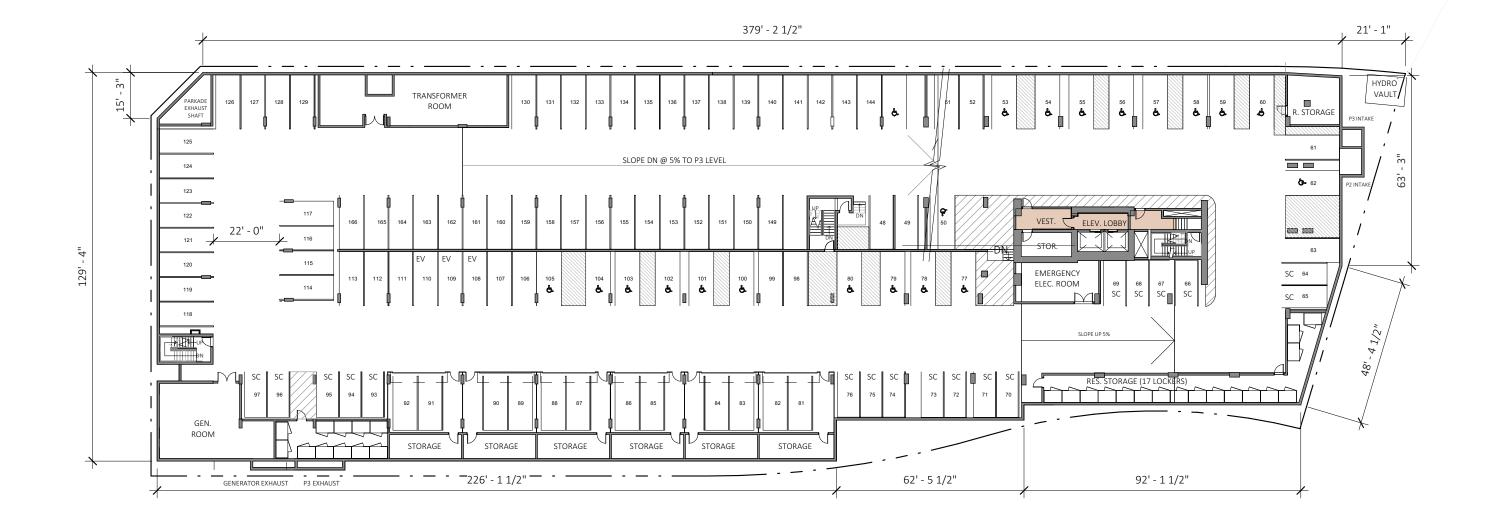
DP Minor Amendment Dec.5, 2022 • revisions to underground parking level room configuration & vehicle parking provided • Vehicle parking count updated in project statistics

Polygon Homes | Francl Architecture Inc. | Hapa Collaborative

M: ARCHITECTURE Iber 5, 2022

FLOOR PLANS PARKING LEVEL 1

23



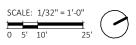
DP Minor Amendment Dec.5, 2022 • revisions to underground parking level room configuration & vehicle parking provided • Vehicle parking count updated in project statistics

FRANCL ARCHITECTURE Iber 5, 2022

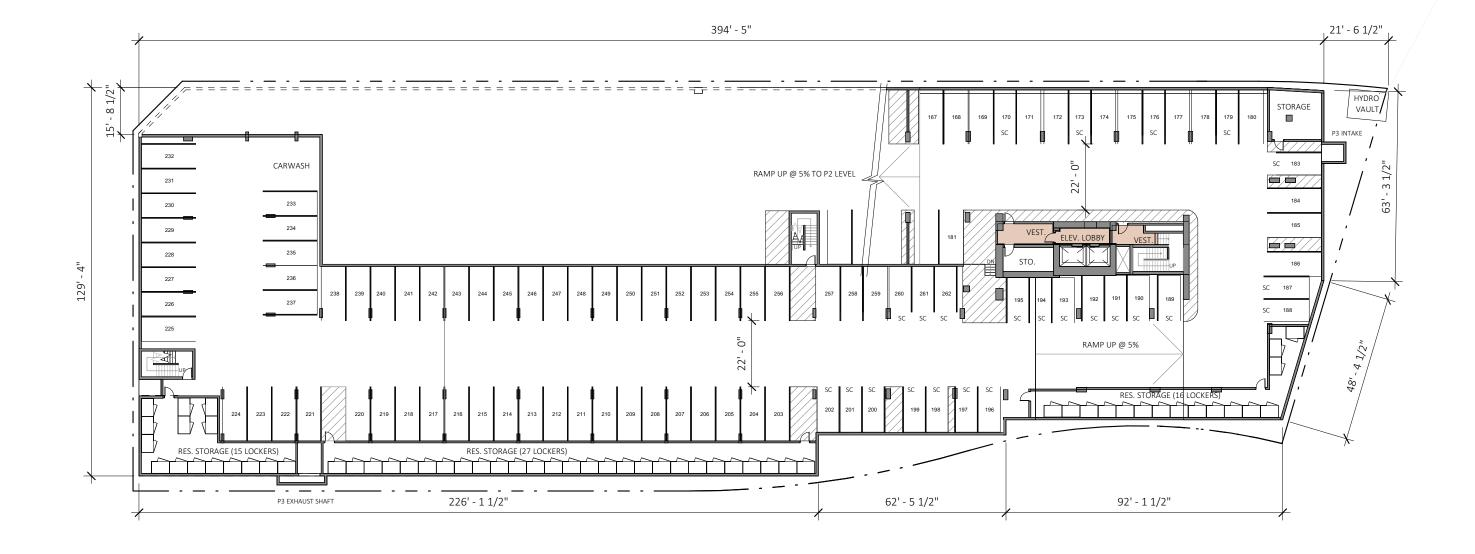
Polygon Homes | Francl Architecture Inc. | Hapa Collaborative

M

FLOOR PLANS PARKING LEVEL 2



24



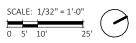
DP Minor Amendment Dec.5, 2022 • revisions to underground parking level room configuration & vehicle parking provided • Vehicle parking count updated in project statistics



Polygon Homes | Francl Architecture Inc. | Hapa Collaborative

M

FLOOR PLANS PARKING LEVEL 3



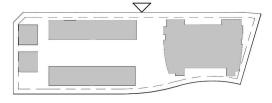


er 5, 2022 Polygon Homes | Francl Architecture Inc. | Hapa Collaborative

May

• colour revision to metallic gold • additional daylighting / Cityhome end units

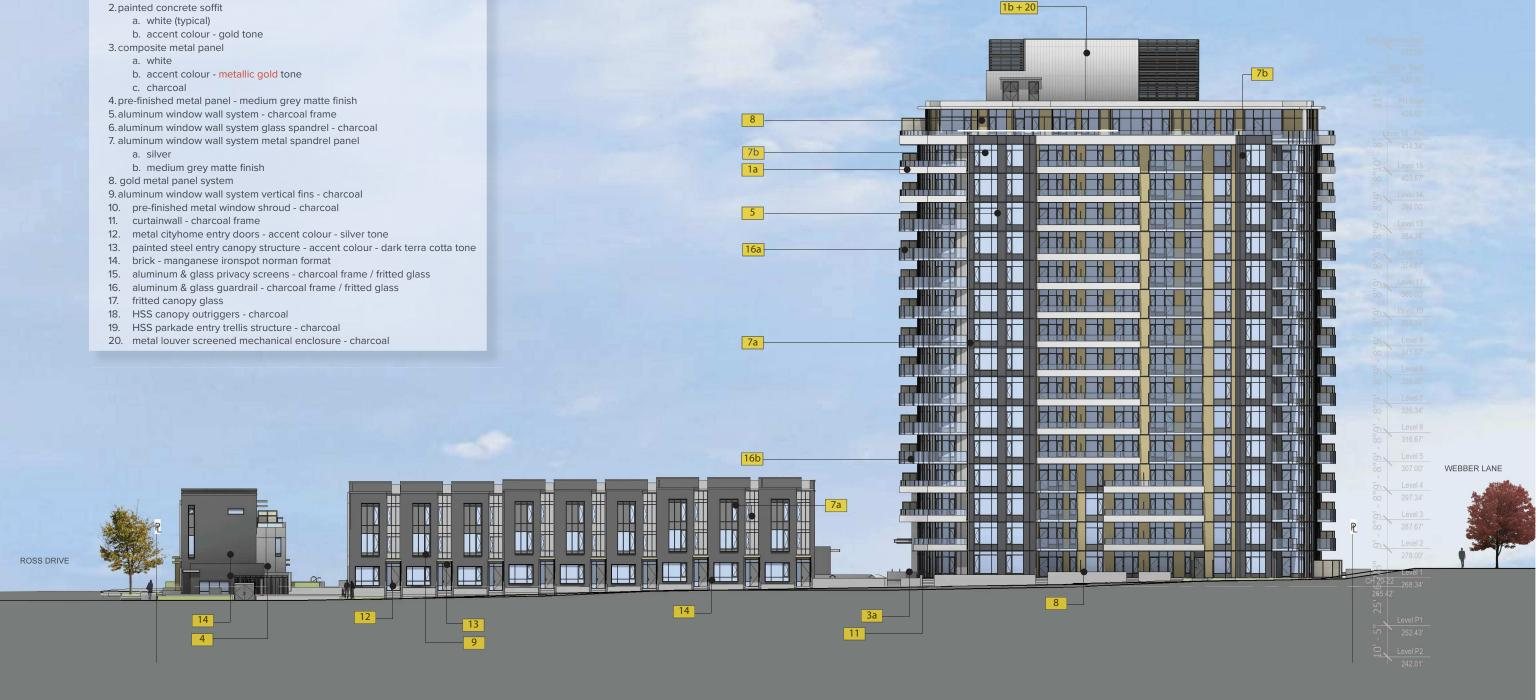
ELEVATIONS WEST ELEVATION BIRNEY AVENUE



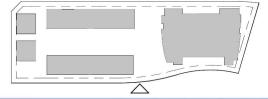
Materials Legend

1.	painted	concrete
----	---------	----------

- a. white
- b. charcoal
- c. accent colour gold tone



ELEVATIONS EAST ELEVATION - SCHOLARS GREENWAY



SCALE: 1/32" = 1'-0'

DP Minor Amendment Dec.5, 2022 • colour revision to metallic gold • additional daylighting / Cityhome end units

Materials Legend



TOWER NORTH ELEVATION - WEBBER LANE

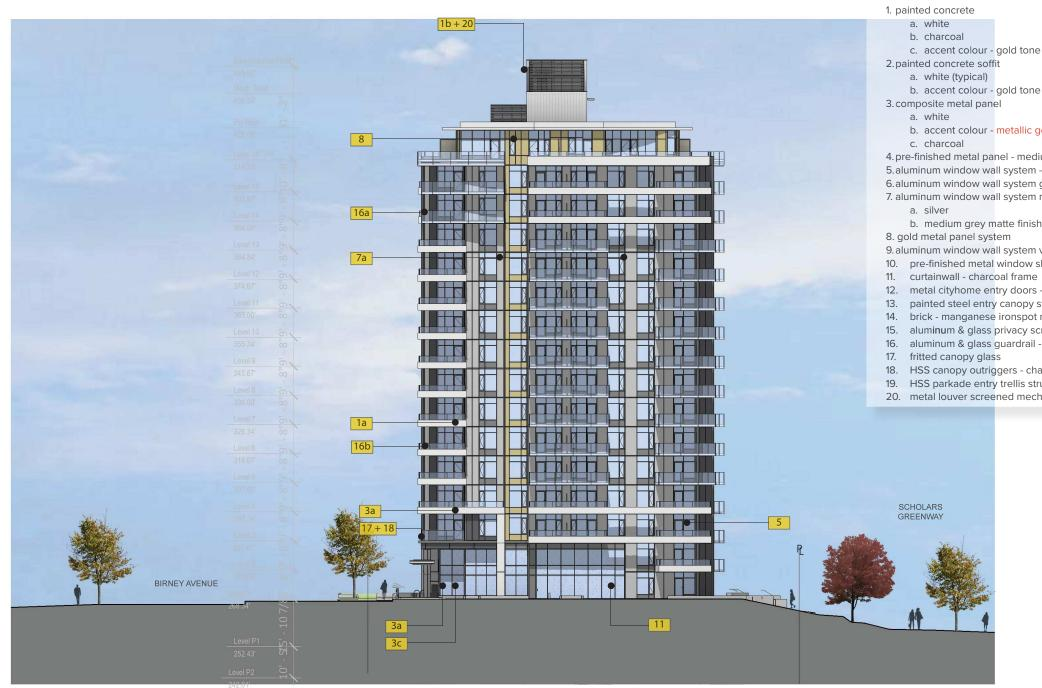


		Ť
		All and a second
Level 4 297.34'		A CARA
		And a
		North Contraction
		- Aller
	BIRNEY AVENUE	
278.00'		HIL
Level 1		
Level P3		
231.59'		

SCALE: 1/32" = 1'-0" 0 5' 10' 25

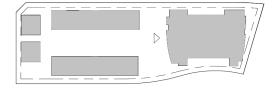
DP Minor Amendment Dec.5, 2022 • colour revision to metallic gold

Materials Legend





ELEVATIONS TOWER SOUTH ELEVATION



- c. accent colour gold tone
- b. accent colour gold tone

b. accent colour - metallic gold tone

- 4. pre-finished metal panel medium grey matte finish 5. aluminum window wall system - charcoal frame
- 6.aluminum window wall system glass spandrel charcoal
- 7. aluminum window wall system metal spandrel panel
 - b. medium grey matte finish
- 9. aluminum window wall system vertical fins charcoal
- 10. pre-finished metal window shroud charcoal
- 12. metal cityhome entry doors accent colour silver tone
- 13. painted steel entry canopy structure accent colour dark terra cotta tone
- 14. brick manganese ironspot norman format
- 15. aluminum & glass privacy screens charcoal frame / fritted glass
- 16. aluminum & glass guardrail charcoal frame / fritted glass
- 18. HSS canopy outriggers charcoal
- 19. HSS parkade entry trellis structure charcoal
- 20. metal louver screened mechanical enclosure charcoal





ELEVATION A City Homes 1 to 9 - East Elevation (Courtyard)

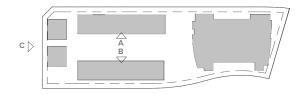






ELEVATION B City Homes 14 to 22 - West Elevation (Courtyard)

ELEVATIONS CITY HOMES EAST & WEST COURTYARD ELEVATIONS

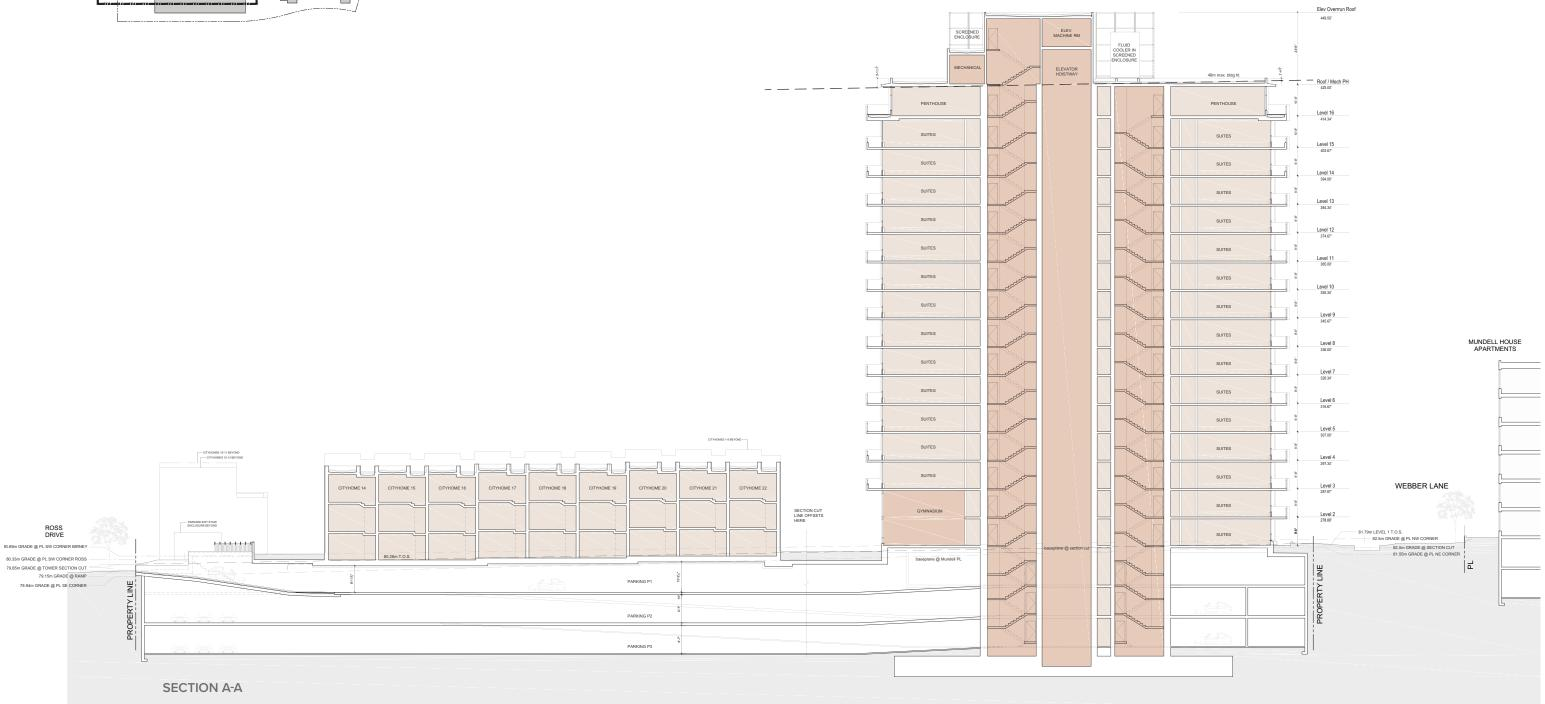


ELEVATION C City Homes 10 to 13 - South Elevation (Ross Drive)

SCALE: 1/32" = 1'-0" 0 5'

DP Minor Amendment Dec.5, 2022 • colour revision to metallic gold



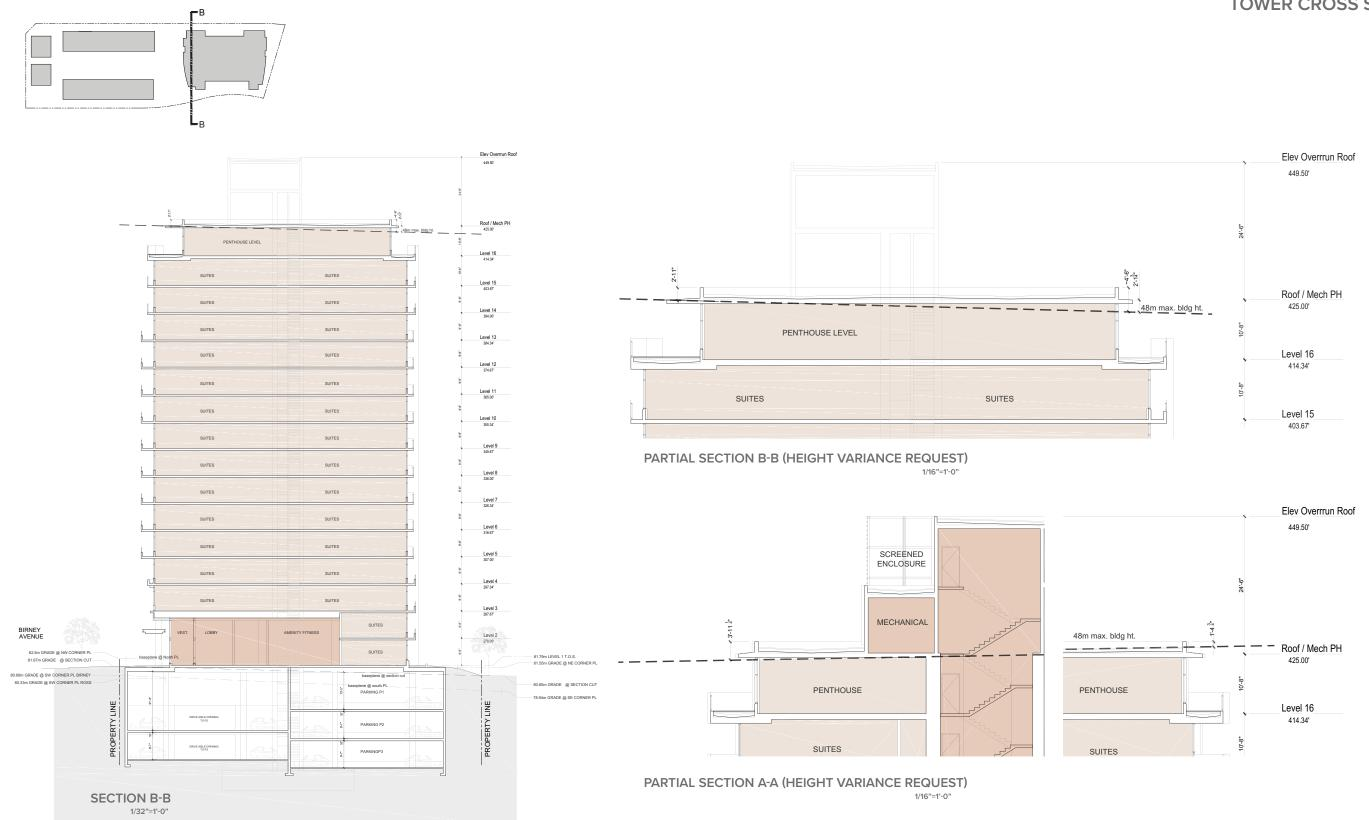


SITE SECTIONS TOWER LONGITUDINAL SECTION

SCALE: 1/32" = 1'-0" 0 5' 10' 25'

DP Minor Amendment Dec.5, 2022 • tower rooftop mechanical penthouse & equipment configuration revised

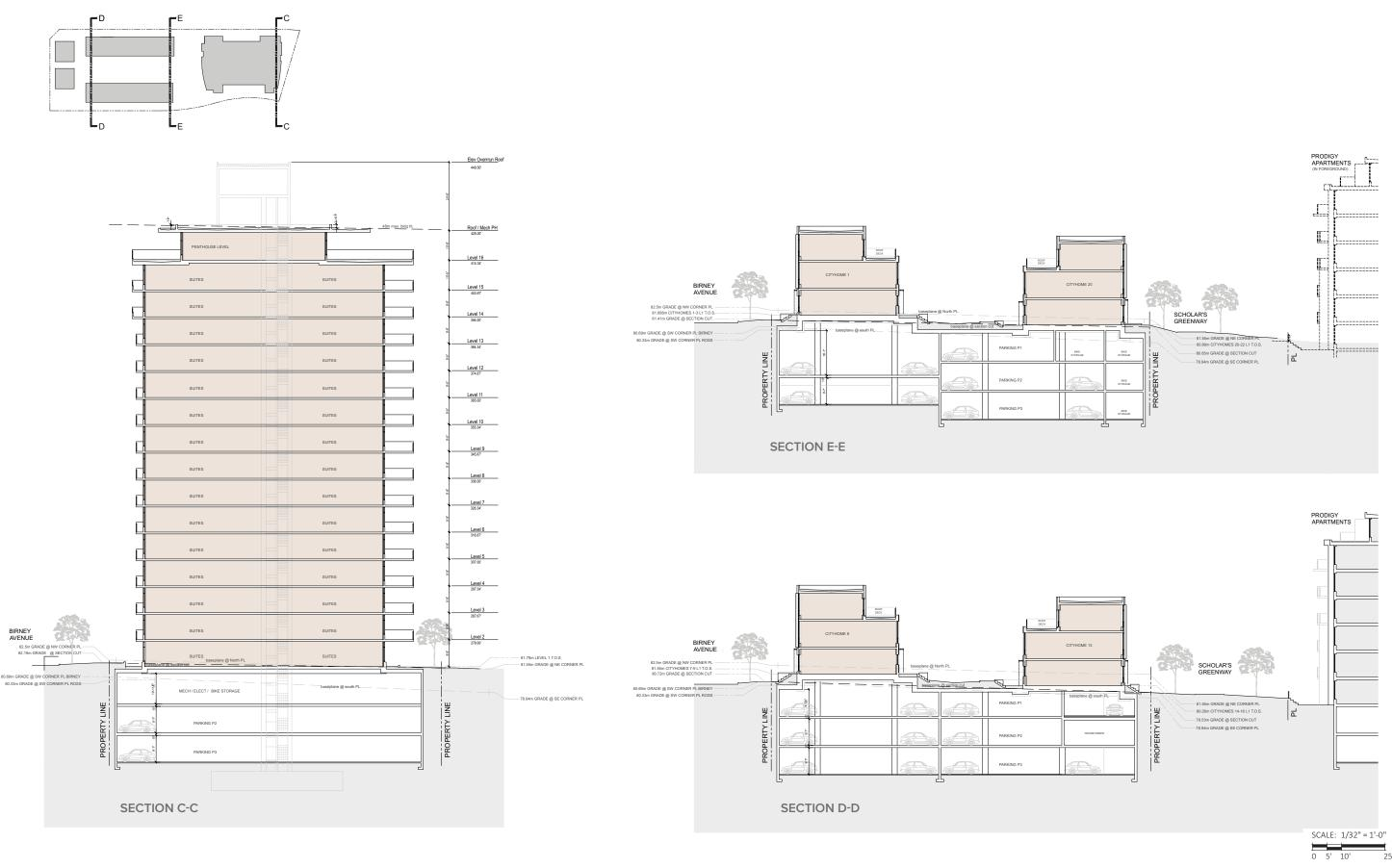
Wordsworth | Revised DP Minor Amendment Submission



SITE SECTIONS TOWER CROSS SECTIONS

DP Minor Amendment Dec.5, 2022 • tower lobby revised

32



SITE SECTIONS **CROSS SECTIONS TOWER AND CITY HOMES**

DP Minor Amendment Dec.5, 2022 - No revisions this page Wordsworth | Revised DP Minor Amendment Submission